

BOSNIA AND HERZEGOVINA MINE ACTION CENTER

"ENHANCING IMPLEMENTATION OF ARTICLE 3&4 OF THE CONVENTION ON CLUSTER MUNITION IN SEE"

- the country coalition concept -



GENERAL INFORMATION for Bosnia and Herzegovina

✓ SIGNED

03-12-2008

✓ RATIFIED

07-09-2010

✓ IN FORCE

01-03-2011





TYPE OF REMAINED CLUSTER MUNITIONS

AERIAL CBU BL 755 (147 bomblets)


262 mm ROCKET ORKAN M87 (288 bomblets)

120 mm Mortar CBU M93 (23 bomblets)




Submunition MK-1





Submunition KB-1





Submunition KB-2





(Article 3.) STOCKPILES AND DESTRUCTION

- ✓ ALL STOCKPILED CLUSTER MUNITIONS WERE DESTROYED IN COOPERATION BETWEEN MINISTRY OF DEFENCE B&H AND UNDP
- ✓ EU FUNDED PROCESS 725.259 €
- ✓ METOD OF DESTRUCTION DELABORATION AND OPEN DETONATION
- ✓ TOTAL CLUSTER MUNITIONS DESTROYED: 455
- ✓ TOTAL CLUSTER
 SUBMUNITIONS DESTROYED: 148.059

RETAINED FOR TRAINING: 30 KB-1 (NPA)





(Article 4.)

2011

- ✓ NPA IN COOPERATION WITH BHMAC DEVELOPED SOP FOR GENERAL SURVEY OF CONTAMINATED AREAS
- ✓ NPA IN COOPERATION WITH BHMAC CONDUCTED THE FIRST PHASE OF GENERAL SURVEY WHICH INCLUDES GENERAL ASSESSMENT

2012

✓ COMMISSION FOR DEMINING IN B&H ADOPTED SOP FOR GENERAL SURVEY AND STANDARD FOR CLEARANCE AND TECHNICAL SURVEY OF CONTAMINATED AREAS



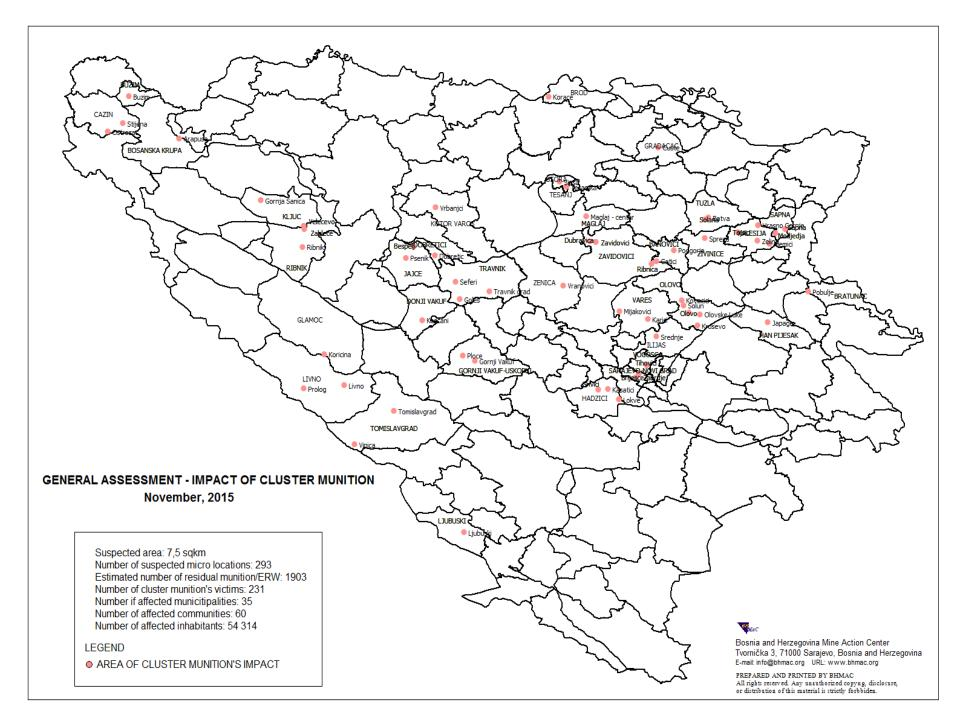
THE SIZE OF THE PROBLEM

	<u>2011</u>	<u>2016</u>
✓ SUSPECTED HAZARDOUS AREA	14,60 km2 *(7,31 km2 4,30 km2)
✓ AFFECTED MUNICIPALITIES	39	35
✓ AFFECTED COMMUNITIES	79	60
✓ AFFECTED INHABITANTS	226.688	54.314
✓ REMAINING UNEXPLODED CBU	3.774	2.000
✓ VICTIMS OF CLUSTER MUNITIONS	225	232



THE SIZE OF THE PROBLEM - 2017

ADMINISTRATIVE LEVEL	Cluster munition suspect hazardous area(km2)
UNSKO-SANSKI CANTON	0.21
POSAVSKI CANTON	0.00
TUZLANSKI CANTON	0.84
ZENIČKO-DOBOJSKI CANTON	2.32
BOSANSKO-PODRINJSKI CANTON	0.00
SREDNJE-BOSANSKI CANTON	1.78
HERCEGOVAČKO-NERETVANSKI CANTON	0.22
ZAPADNO-HERCEGOVAČKI CANTON	0.00
CANTON SARAJEVO	0.38
CANTON 10	0.43
FEDERATION BIH	6.18
REPUBLIC OF SRPSKA	1.13
DISTRICT BRČKO	0.00
BOSNIA AND HERCEGOVINA	7.31





RESULTS 2012-2016 (Article 4.)

Accredited organizations	No. Tasks	Technical survey and clearance m2	CBU	UXO
NORWEGIAN PEOPLE AID	34	3,156,738	1,095	34
ARMED FORCES OF B&H	10	628,862	225	17
CIVIL PROTECTION OF FB&H	5	216,181	65	35
NVO PRO VITA	1	90,990	125	0
TOTAL	50	4,092,771	1,510	86

Nontechnical survey – canceled area 3,2 km² Technical survey and clearance 4,09 km² (TS 65% - Clearance 35%) Land Release: 7,29 km² or 50% SHA



RESULTS 2017 (Article 4.)

Accredited organizations	No. Tasks	Technical survey and clearance m2	CBU	UXO
NORWEGIAN PEOPLE AID	2	234,674	47	1
ARMED FORCES OF B&H	4	89,240	106	3
CIVIL PROTECTION OF FB&H	2	382,205		
TOTAL	8	706,119	153	4

CAPACITY FOR TS AND CLEARANCE

- ✓ 2 GOVERNMENT ORGANIZATIONS (AF of B&H and CP of FB&H)
- ✓ 2 NGO (NPA and PRO VITA)
- ✓ ACCREDITED ORGANIZATIONS DISPOSE WITH 174 MEMBERS OF OPERATIONAL STAFF AND 61 LOCATORS



PREPARED PROJECTS FOR TS and CL.

SurveyID	Administrative level	Municipality	Location	Area m2
9526	KANTON 10	Livno	Prolog 2	56,164
9992	SARAJEVO	Sarajevo-Novi Grad	Brijesce - Svabino brdo	14,793
10066	SREDNJE BOSANSKI	Travnik	Travnik - Grad	12,626
10645	TUZLANSKI	Sapna	Sapna - Kraljevici	23,967
10662	TUZLANSKI	Sapna	Medjedja	22,174
10672	SREDNJE BOSANSKI	Jajce	Psenik - Gornji Prudi	31,190
10673	SREDNJE BOSANSKI	Jajce	Psenik - Jelik	34,105
10856	SARAJEVO	Hadzici	Lokve - Djurino Brdo	35,210
4207	REPUBLIKA SRPSKA	Kotor Varos	Vecici	33,204
4208	REPUBLIKA SRPSKA	Han Pijesak	Japaga	154,082
4282	REPUBLIKA SRPSKA	Bratunac	Zaseok Krke-nastavak	41,306
4318	REPUBLIKA SRPSKA	Brod	Korace-Memenik-Regovac	43,584
4335	REPUBLIKA SRPSKA	Ribnik	Bare-Ribnik	45,466
4409	REPUBLIKA SRPSKA	Krupa Na Uni	Rejon Grabovac	8,190
4694	REPUBLIKA SRPSKA	Brod	Novo Selo-nastavak 1	95,497
4696	REPUBLIKA SRPSKA	Brod	Novo Selo-nastavak 2	98,352
4697	REPUBLIKA SRPSKA	Brod	Novo Selo-nastavak3	70,543
4716	REPUBLIKA SRPSKA	Brod	Ukrinari-kasetna municija	72,017
				892 471

892,471

Report Article 7 for 2016 — International cooperation and assistance needed - budget of 2,5 milion € for 2 sq km TS and Cl. operations



RISK EDUCATION (article 4.)

- ✓ BHMAC IS CONDUCTING RISK EDUCATION ACTIVITIES (NTS)
- ✓ ACCREDITED ORGANISATIONS IMPLMENTATION PROJECTS (MRE)



2016

Projects	Municipality	Organization	Educated inhabitans
Dubocevo-Velečani	Kljuc		150
Crna Ljut	Capljina	NPA	117
Pasa Bunar	Tuzla	INFA	166
Novo selo	Brod		40
	473		

BH MAC

VICTIMS OF CLUSTER MUNITIONS

- ✓ CLUSTER MUNITIONS VICTIMS ARE EQUAL WITH OTHER PEOPLE WITH DISABILITIES
- ✓ NGOs FOR VICTIMS ASSISTANCE (mine/cluster/ERW) ARE IMPLEMENTING OF THE SMALL PROJECTS
- ✓ VICTIMS OF CLUSTER MUNITIONS (2011-2016): 1 injured

Date: 10-08-2016 Municipalities: MOSTAR

Type of cluster submunition: KB-1

Age group: child

Activities: livestock breeding



PLAN 2016-2018 (Article 4.)

STRATEGIC GOAL Ensure conditions for continuous and efficient mine action operations of technical survey and clearance of cluster munition, in accordance of country's needs, required material, financial and human resources and high level of quality assurance

Operational goal 1 complete the first amendment to the Standard of technical survey and clearance of cluster munitions

Operational goal 2 complete the first phase of general survey of suspected locations potentially contaminated by cluster munitions

Operational goal 3 completely eliminate suspected hazardous areas potentially contaminated by cluster munitions

THANK YOU FOR YOUR ATTENTION!

BOSNIA AND HERZEGOVINA MINE ACTION CENTAR



PHONE: 033 253 800

FAX: 033 464 565

MAIL: INFO@bhmac.org